# Evaluating Effectiveness of UAS Mounted Sensors for Multi-purpose Mapping of Marshes and Beaches in the NERRS Sentinel Site Network

Presented by Nina Garfield, NOS/OCM

PI: Kirk Waters, OCM Jamie Carter, OCM 3/8/17



#### Presentation Outline

- Project Questions/Applications
- Introduction to the NERRS Sentinel Site Program
- Project Locations
- Project Scope/Objectives
- Lessons Learned/Accomplishments

#### TRL STATUS

Current: TRL 5 – Concept Validated in Relevant Environment

Project End Date:

- •TRL 7 Prototype Demonstration in Relevant Environment
- •TRL 8 System-Demonstration in an Operational Environment

### General Questions to Address

#### Vegetation Mapping

Driver: Monitoring/mapping short term variability and long-term changes in habitat/vegetation through using standardized protocols

- Can this imagery provide a product of better or equal value than imagery acquired through manned or satellite platforms?
- If so, what are the tradeoffs?

#### Elevation

Driver: Need to understand how current/projected water level/inundation patterns effect vegetated habitats

- Can a UAS mounted lidar penetrate marshes better than manned aircraft mounted lidar?
- Can UAS-derived lidar provide a product of equal value elevation transects and manned lidar products of beach environments?
- How does the elevation generated from structure from motion (SfM) and UAS mounted lidar compare?

## **Applications of UAS Products**

NERRS	Local/Regional Projects			
Habitat Classification	Derelict Crab-Pot Locations			
Emergency Response	Sea Otter Foraging Areas			
Invasive Mapping	Wildlife Surveys/Populations Census/Seabird Nesting Surveys			
Submerged Aquatic Vegetation	Shellfish Bed Mapping			
Digital Elevation Models	Shoreline Change Monitoring			
Water Quality Monitoring	Ice Cover on marshes			
Water Level Change and Inundation Impacts on Coastal Habitats	Sea Level Rise Impacts on Coastal Communities			

#### Audiences for UAS Project Outcomes

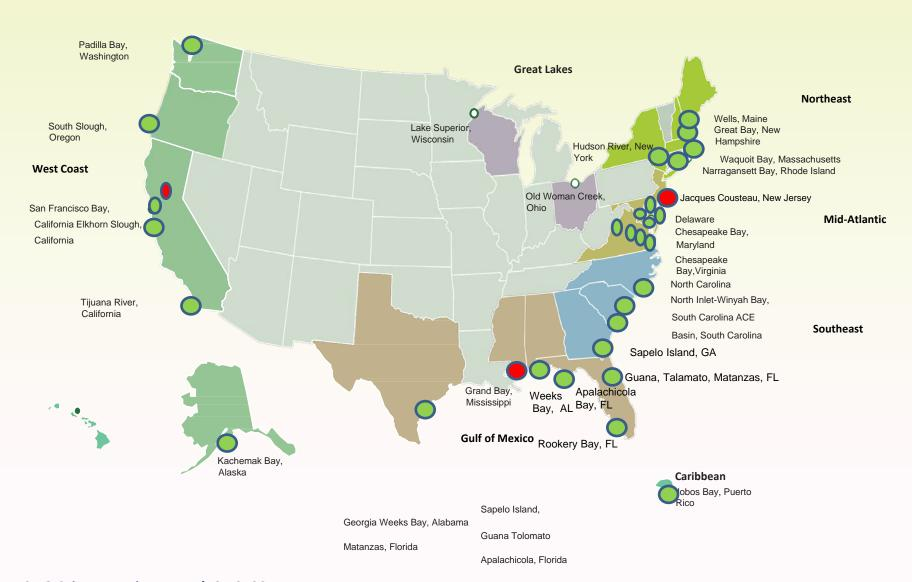
- NERRS Mapping and Sentinel Site Priorities
- Coastal Managers -resilience planning, emergency response, and habitat management
- Wildlife Managers
- Researchers/Modelers/Decision Makers

## Partners/Collaborators

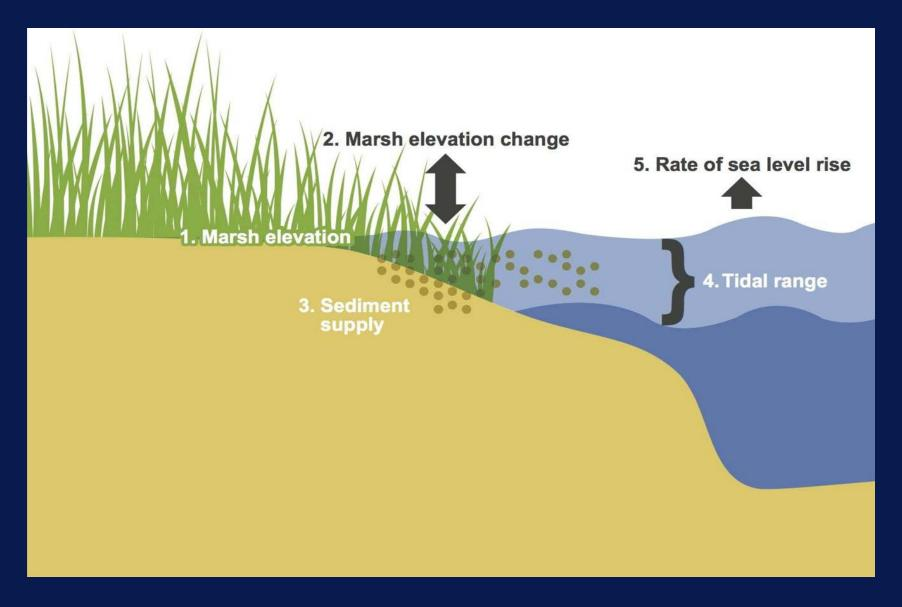
- UAS Office
- NOS Office for Coastal Management
- Grand Bay, Jacques Cousteau, San Francisco Bay, and Wells NERRs
- Quantum Spatial/Precision Hawk contractor



#### **NERRS Sentinel Site Network**



#### Indicators of Marsh Resilience



#### Sentinel Site Infrastructure

#### **Vertical Control**

- Benchmark network tied to NSRS
- Use of Digital leveling or GPS occupations

#### **Elevation and sediment dynamics**

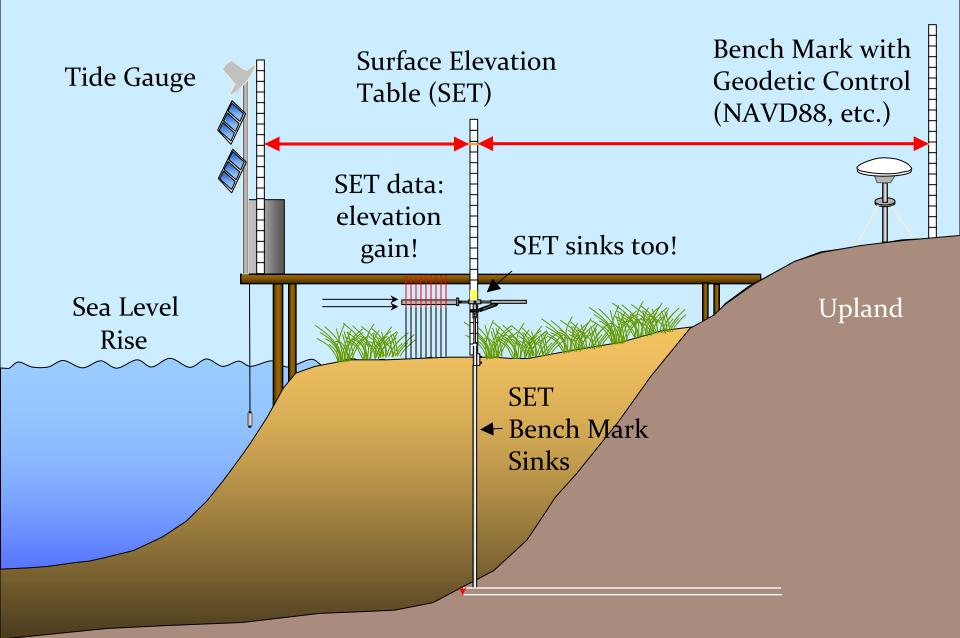
- Surface elevation tables
- Marker horizons

#### Vegetation surveys

- Emergent marsh plots along transects
- Marsh grass elevation/species composition

#### Water level monitoring

- •Site-specific NERRS Data loggers/NOAA tide stations
- Ground water wells



Need to monitor stability of SET benchmarks over time



#### Jacques Cousteau NERR, New Jersey

- Marsh/Dune Habitat
- Elevation captured by RTK transects and lidar from aircraft
- •Focus assessing: 1) ability of imagery to discriminate various vegetation types; 2) horizontal accuracy; and 3) accuracy of lidar from UAS compared to RTK of beach environments can we get within 10 cm accuracy?

#### North Brigantine State Natural Area

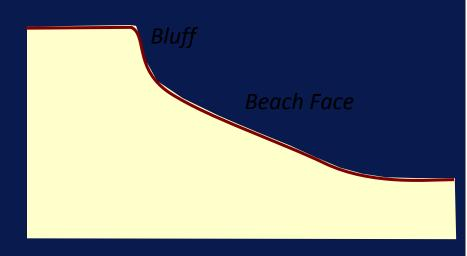


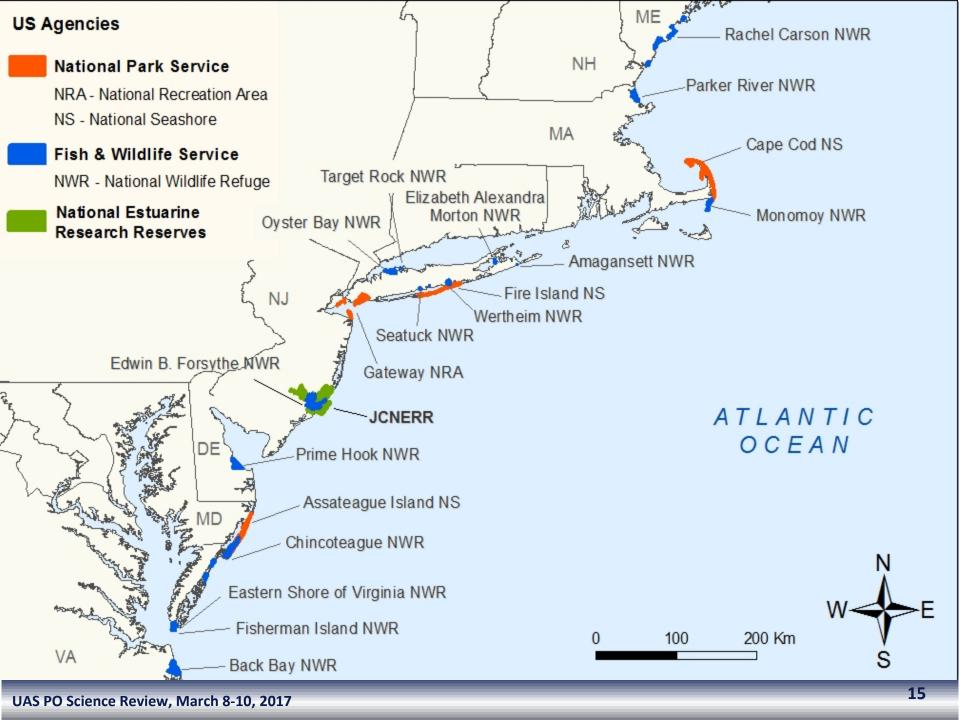
### **2-D Beach Cross Sections**











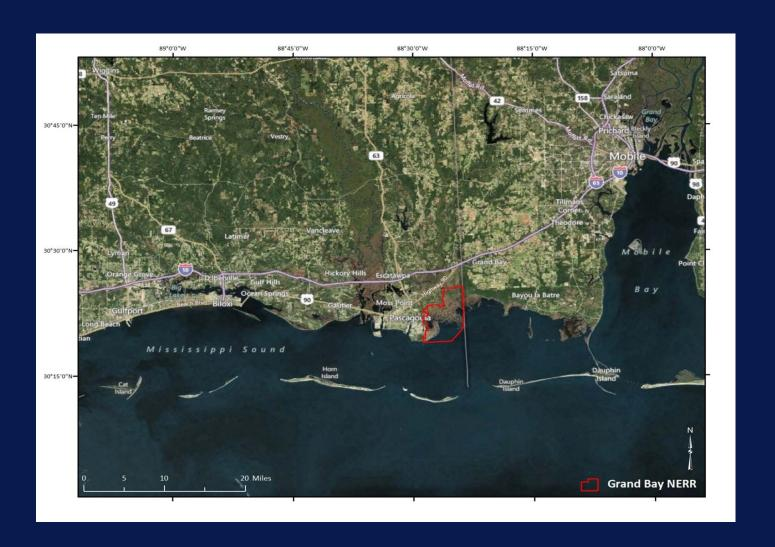
## San Francisco Bay NERR, CA

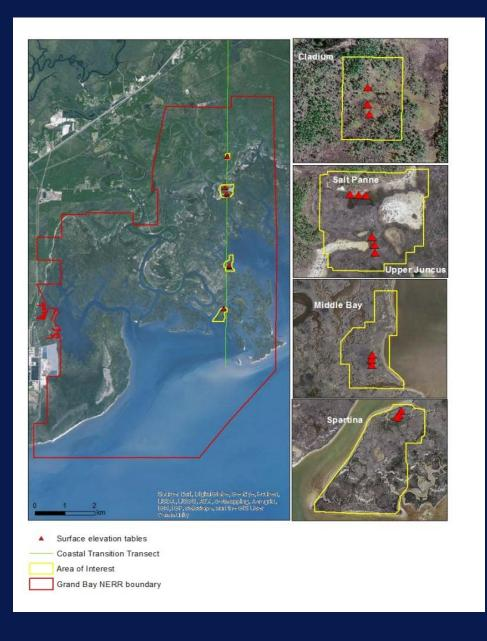






## Grand Bay NERR, MS







Pine savanna, pinus elliottii palustris



Black Needlerush, Juncus roemerianus



Smooth Cordgrass, Spartina alterniflora

#### Project Scope and Objectives

## Acquire multi-spectral imagery and lidar in three different ecosystems

- •Evaluate horizontal and vertical accuracy of unmanned aerial system (UAS) imagery and lidar
- •Evaluate lidar to measure ground elevations through marsh vegetation compared to manned systems lidar
- •Assess trade-offs between UAS lidar and RTK transects on dunes
- •Compare accuracy of SfM and lidar-derived DEMs of marsh and dune features
- •Compare effectiveness of UAS imagery to manned systems imagery for vegetation mapping
- Evaluate gains from combining UAS lidar to imagery for vegetation mapping
- •Evaluate ability of the private sector to provide UAS-based data using a Brooks Act contract

One survey at JCNERR and GBNERR and two at SFBNERR to provide multi-season imagery and elevation repeatability

## **Project Products**

- Multi-spectral (at least four-band) image threecentimeter resolution or better
- DEM from lidar flown on a UAS
- Lidar data classified for ground, water, and unclassified with a non-vegetated vertical accuracy of 10 centimeters or better
- A digital elevation model from SfM

## Technical Project Plan Contract

- Contracted imagery and lidar surveys through the Coastal Geospatial Services Contract to Quantum Spatial and PrecisionHawk
- PrecisionHawk Lancaster platform, five-band multispectral imager, a Velodyne PUCK lidar
- Flights at altitudes of 250 to 300' for imagery/50 meters for lidar
- Exact specifications will be determined by the contractor to meet the data requirements

## Airspace Classification

	Military Area	Refuge	State Owned	Class B	Class C	Class D	Class E	Class G
Jacques Cousteau, NJ		Х	Х		x			
San Francisco Bay, CA	Χ		X	X				
Grand Bay, MS			Х				x	

# Lessons Learned So Far – Timing Delays in Receiving COA and Permits

#### **Rush Ranch COA Timeline**

- April 2016 Grant awarded
- •May 2016 PrecisionHawk submitted COA request
  - Expected six-to-eight-week turnaround
- September 2016 No COA yet, conducted field work anyway
- October 2016 Vegetation window passed
- •December 2016 COA approved, good until April 2017
- •February 2017 COA re-issued and extended 2 years
- •June 2017 Target collect time to avoid endangered species

#### Conclusions and Lessons

- Certificate of Authorization
- Takes longer than estimated
- Might not fit your window
- Land Ownership
- Permission can take time
- You may be denied
- Contracting
- Long process
- Rapid response a challenge

## Accomplishments

- Ground control/vegetation classes acquired at SFBNERR in September, 2016
- Environmental compliance completed
- COA approval/Extension for SFBNERR
- JCNERR field work completed week of March 6, 2017
- Planning for GBNERR underway